PRCP schedule

Environmental Protection Act 1994

PRCP Schedule PRCP_P- EA-100265081_V1

This is the approved form for a PRCP schedule issued by the administering authority under Chapter 5 of the Environmental Protection Act 1994.

PRCP schedule: PRCP_P-EA-100265081_V1

PRCP schedule holder(s)

Name(s)	Registered address
Queensland Coking Coal Pty Ltd	Level 6, Suite 2, 12 Creek Street, Brisbane QLD
Qld Coal Aust No.1 Pty Ltd	4000

Location details

Location(s)	
Mining Lease (ML) 700073	

Take effect

In accordance with section 202B of the *Environmental Protection Act 1994* (EP Act), the PRCP schedule has effect on the day the environmental authority for carrying out relevant activities on land to which the schedule relates takes effect. Pursuant to section 202C of the EP Act, a PRCP schedule continues in force until the environmental authority for the relevant activities to which the PRCP schedule relates is cancelled or surrendered, even if the resource tenure expires or is cancelled and even if the relevant environmental authority is suspended under Chapter 5, part 11 or 11A of the EP Act.

Signature

5 April 2024

Date

Juliana McCosker

Department of Environment, Science and Innovation Delegate of the administering authority Environmental Protection Act 1994 **Enquiries:**

Business Centre (Coal) PO Box 3028, Emerald QLD 4720

Phone: (07) 4987 9320

Email: CRMining@des.qld.gov.au

Page 1 of 40 • ESR/2019/4973 • Version 1.00 • Last reviewed 19 MAY 2021



Obligations under the Environmental Protection Act 1994

Pursuant to section 202E of the EP Act, if there is an inconsistency between an environmental authority and a PRCP schedule, the environmental authority prevails to the extent of the inconsistency.

Pursuant to section 285 of the EP Act:

- the holder of a PRCP schedule must commission an audit of the schedule by a rehabilitation auditor for the following periods (each an audit period)
 - (a) the 3-year period starting on the day the schedule takes effect
 - (b) each 3-year period starting on the day after the previous audit period ended.
- the holder must, within 4 months after the end of each audit period, give the administering authority -
 - (a) the rehabilitation auditor's report (an audit report) about the audit that complies with section 286 of the EP Act, and
 - (b) a declaration for the audit report that complies with section 285 of the EP Act.

In addition to the requirements found in the conditions of this PRCP schedule, the holder must also meet their obligations under the environmental authority, the EP Act, and the regulations made under the EP Act. For example, the holder must comply with the following provisions of the EP Act:

- general environmental duty (section 319)
- duty to notify environmental harm (section 320-320G)
- offence of causing serious or material environmental harm (sections 437-439)
- offence of causing environmental nuisance (section 440)
- offence of depositing prescribed water contaminants in waters and related matters (section 440ZG)
- offence to place contaminant where environmental harm or nuisance may be caused (section 443).

PRCP schedule

The PRCP schedule incorporates the following sections:

- Section A Conditions of PRCP schedule
- Section B Final site design and reference maps
- Section C Post mining land uses
- Section D Attachments
- Section E Definitions

Section A - Conditions of PRCP schedule

Pursuant to section 206A of the EP Act:

- it is a condition of this PRCP schedule that, in carrying out a relevant activity under the schedule, the holder must comply with a requirement stated in the environmental authority relevant to carrying out the activity.
- it is a condition of this PRCP schedule that the holder must comply with the following matters stated in the schedule -
 - (a) each rehabilitation milestone and management milestone
 - (b) when each rehabilitation milestone and management milestone is to be achieved

There are no conditions beyond those contained in section 206A of the *Environmental Protection Act 1994* that apply to this PRCP schedule.

General conditions

PRCP1 Prior to any significant disturbance occurring within the mining lease, the holder must nominate in writing to the administering authority, a commencement date for the authorised activities.

Note: that for the purposes of this condition, significant disturbance means disturbance of the land surface or clearing of vegetation but does not include access tracks for land management, fire breaks or disturbance associated with environmental monitoring.

PRCP2 The holder must comply with each milestone criteria stated in the schedule.

Where land becomes available for rehabilitation earlier than the nominated 'Date area is available', progressive rehabilitation for that land must commence as soon as practicable. Progressive rehabilitation commenced early under this condition must be carried out in accordance with the milestones and criteria in this schedule, except that each of the dates by which milestones are to be completed is brought forward by the same amount of time as the commencement was brought forward.

PRCP4 The holder must keep records in relation to relevant matters for a minimum of five years and provide such records to the administering authority on request.

Relevant matters for this condition include, but are not necessarily limited to, the following:

- i) Rehabilitation activities and the results of these activities;
- ii) Maintenance activities and the results of maintenance activities;
- iii) Monitoring activities and the results of monitoring;
- iv) Designs, drawings, specifications or any similar documents required under the PRCP schedule; and
- v) Certifications, assessments, investigations, inspections, audits or any similar processes carried out in relation to rehabilitation milestones or milestone criteria.

PRCP5 Where an area achieves a rehabilitation milestone, it must be maintained and continue to comply with the rehabilitation milestone criteria for that rehabilitation milestone.

PRCP6 Where an area has achieved the final rehabilitation milestone, it must be maintained and continue to comply with the rehabilitation milestone criteria for the final milestone and continue to be in a stable condition, until the area is progressively certified according to the requirements of the EP Act, or that area is surrendered.

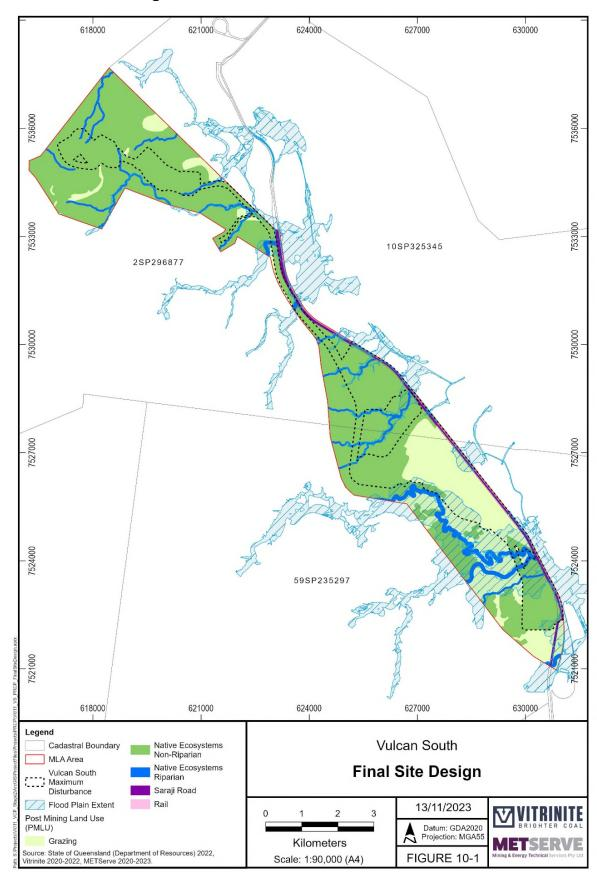
- PRCP7 By 1 December 2024, or prior to significant disturbance as per condition PRCP1 (whichever is the earlier), the holder must submit a PRCP amendment application to the administering authority which:
 - Proposes monitoring locations and hydrogeological units to replace all 'TBD' values in Attachment 6 - Groundwater Monitoring Locations; and
 - ii) Considers the requirements of the administering authority's, or its successor's, most recent edition of the Guideline: "Using monitoring data to assess the groundwater quality and potential environmental impacts" (DES, 2021).
- PRCP8 The holder must provide to the Department, bore specific limits for quality characteristics identified in PRCP schedule **Attachment 7 Groundwater Quality Limits** before completion of the first rehabilitation milestone due on **31 December 2026**.
- PRCP9 Groundwater monitoring must demonstrate the baseline groundwater quality is within the trigger values listed in **Attachment 7 Groundwater Quality Limits** at the locations listed in **Attachment 6 Groundwater Monitoring Locations** for a minimum of 5 consecutive years after achievement of the final rehabilitation milestone.
- PRCP10 Disturbance due to exploration activities in areas not authorised to be mined must be rehabilitated in accordance with the provisions detailed in the *'Eligibility criteria and standard conditions for exploration and mineral development projects'* or its successor, with the exception that land must be rehabilitated to a stable condition that achieves the relevant PMLU as indicated by Figure 1 Final Site Design. Stable condition is defined by s111A of the EP Act. Stable condition is defined by s111A of the EP Act.
- **PRCP11** Monitoring and maintenance must be carried out in accordance with:
 - the monitoring and maintenance program described in the rehabilitation planning part relating to this PRCP schedule; and
 - ii) any requirement under this PRCP schedule.

Note: The areas prescribed for each rehabilitation area and that depicted in the figures of this schedule provide for areas of buffer in which the activities may occur provided for flexibility. Where there is an inconsistency in the areas or locations depicted in the environmental authority **P-EA-100265081** and this PRCP Schedule, the environmental authority prevails to the extent of the inconsistency. The total area of authorised disturbance is that prescribed in **Table A1 – Maximum disturbance area** for each mining area of environmental authority **P-EA-100265081**.

END OF CONDITIONS

Section B - Final site design and reference maps

Figure 1 – Final Site Design



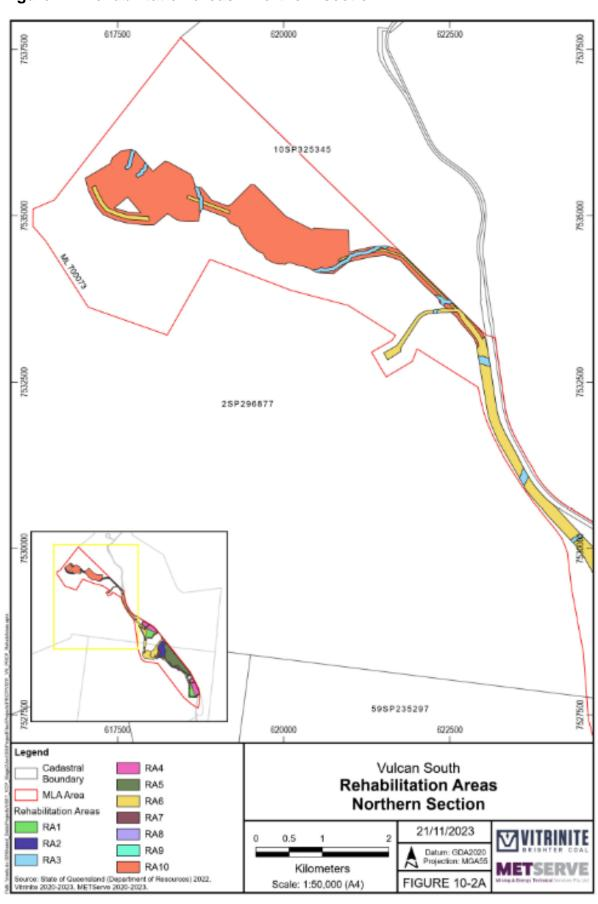


Figure 2 - Rehabilitation areas - northern section

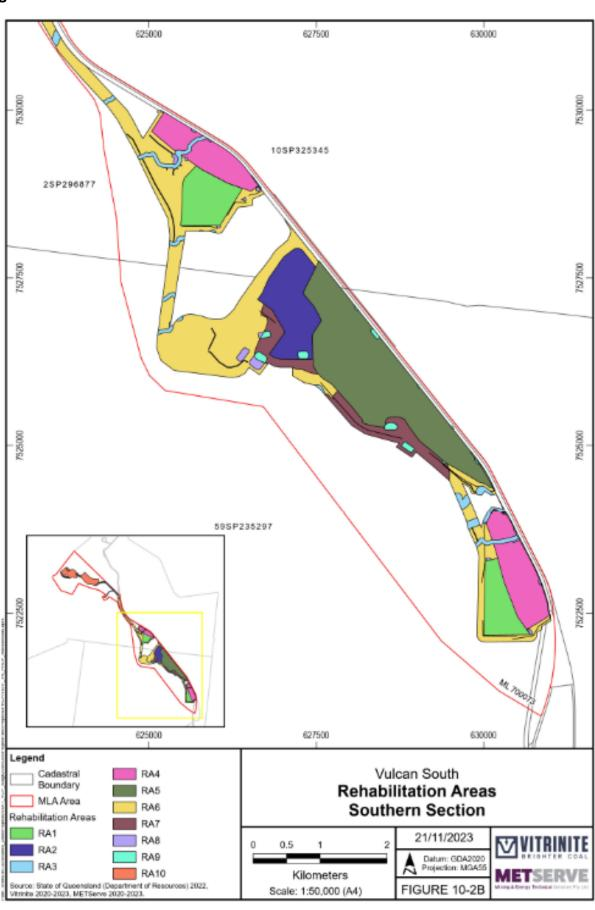


Figure 3 – Rehabilitation areas – southern section

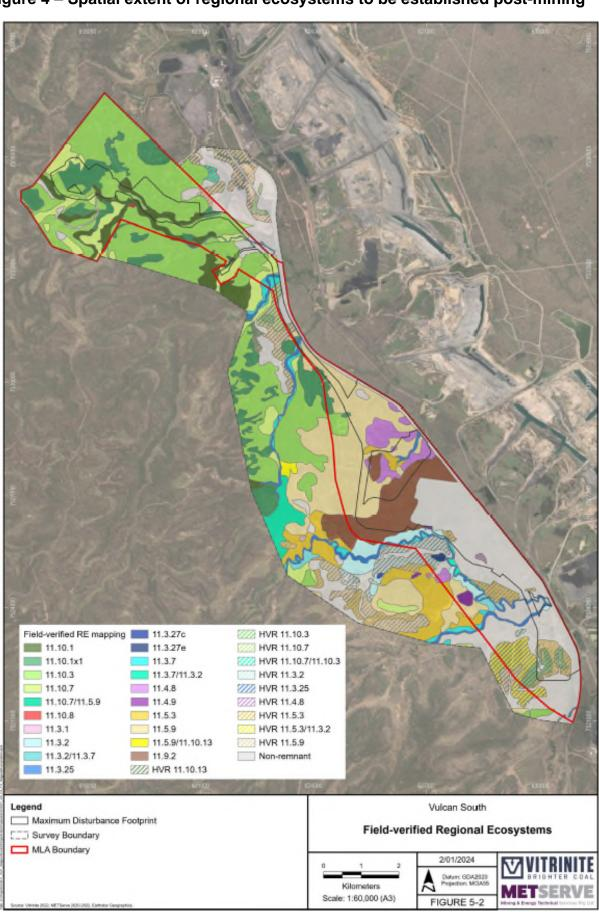


Figure 4 – Spatial extent of regional ecosystems to be established post-mining

Section C - Post mining land uses

(RA1) Rehabilitation area 1

				Post-mining	ost-mining land uses (PMLU)							
Rehabilitation are	ea						RA1					
Relevant activitie	es .				North and South Ex-Pit Waste Rock Dump							
Total rehabilitation	on area size (h	a)		100.6 ha								
Commencement	of first milesto	ne: RM3		1-Aug-26								
PMLU					Native Ecosystem (RE11.4.8, 11.5.3 and 11.10.3)							
Date area is available	31/07/26	10/12/27	31/07/30	10/12/31	10/12/32							
Cumulative area available (ha)	56	56	100.6	100.6	100.6	100.6						
Milestone completed by	10/12/27	10/12/28	10/12/31	10/12/32	10/12/38	10/12/42						
Milestone Reference				C	Cumulative are	a achieved (ha	n)					
RM3	56	56	100.6									
RM4		56	56	100.6								
RM5		56	56	100.6	100.6							
RM6					56	100.6						
RM10					56	100.6						

(RA2) Rehabilitation area 2

				Post-minin	g land uses	(PMLU)					
Rehabilitation are	ea						RA2				
Relevant activitie	es .			Main Ex-pit Waste Rock Dump							
Total rehabilitation	on area size (h	a)		91.1 ha							
Commencement	of first milesto	ne: RM3		1-Aug-27							
PMLU					Low-intensity cattle grazing						
Date area is available	31/07/27	10/12/28	10/12/29								
Cumulative area available (ha)	91.1	91.1	91.1								
Milestone completed by	10/12/28	10/12/29	10/12/39								
Milestone Reference					Cumulative are	a achieved (ha	n)				
RM3	91.1										
RM4		91.1									
RM5		91.1									
RM6			91.1								
RM10			91.1								

(RA3) Rehabilitation area 3

				Post-mining	g land uses	(PMLU)					
Rehabilitation are	ea						RA3				
Relevant activitie	es			Reinstated Watercourses							
Total rehabilitation	on area size (h	a)		46.1							
Commencement	of first milesto	one: RM3		1-Aug-34							
PMLU					Native ecosystems – riparian (RE11.3.25)						
Date area is available	31/07/34	31/07/35	10/12/36	10/12/37 10/12/46							
Cumulative area available (ha)	23.1	46.1	46.1	46.1 46.1							
Milestone completed by	10/12/35	10/12/36	10/12/37	10/12/46	10/12/47						
Milestone Reference				C	Cumulative are	a achieved (ha	a)				
RM3	23.1	46.1									
RM4		23.1	46.1								
RM5		23.1	46.1	46.1							
RM8				23.1	46.1						
RM9				23.1	46.1						

(RA4) Rehabilitation area 4

				Post-mining	g land uses	(PMLU)						
Rehabilitation are	ea						RA4					
Relevant activitie	es				North and South In-pit Dumps							
Total rehabilitation	on area size (h	a)		135.4 ha								
Commencement	of first milesto	ne: RM2		1-Aug-25								
PMLU					Native ecosystems (RE11.4.8, 11.5.3 and 11.10.3)							
Date area is available	31/07/25	31/07/26	31/07/30	31/07/31	10/12/32	10/12/33	10/12/37	10/12/41	10/12/42			
Cumulative area available (ha)	32.7	62.1	92.4	135.4	135.4	135.4	135.4	135.4	135.4			
Milestone completed by	10/12/26	10/12/27	10/12/31	10/12/32	10/12/33	10/12/37	10/12/41	10/12/42	10/12/43			
Milestone Reference				C	Cumulative are	a achieved (ha	a)					
RM2	32.7	62.1	92.4	135.4								
RM3	32.7	62.1	92.4	135.4								
RM4		32.7	62.1	92.4	135.4							
RM5		32.7	62.1	92.4	135.4	135.4	135.4	135.4				
RM7						32.7	62.1	92.4	135.4			
RM9						32.7	62.1	92.4	135.4			

(RA5) Rehabilitation area 5

				Post-mi	ning land (uses (PML	U)						
Rehabilitation ar	rea						RAS	5					
Relevant activitie	es					M	lain In-pit Wast	te Rock Dump					
Total rehabilitati	ion area size (ha)		264.7 ha									
Commencement	of first milest	tone: RM2		1-Aug-26									
PMLU				Low-intensity cattle grazing									
Date area is available	31/07/26	31/07/28	31/07/29	31/07/30	31/07/31	10/12/32	10/12/33	10/12/39	10/12/40	10/12/41	10/12/42		
Cumulative area available (ha)	39.9	134.8	178.6	220.4 264.7 264.7 264.7 264.7 264.7							264.7		
Milestone completed by	10/12/27	10/12/29	10/12/30	10/12/31	10/12/32	10/12/33	10/12/39	10/12/40	10/12/41	10/12/42	10/12/43		
Milestone Reference					Cumulativ	e area achie	ved (ha)						
RM2	39.9	134.8	178.6	220.4	264.7								
RM3	39.9	134.8	178.6	220.4	264.7								
RM4		39.9	134.8	178.6	220.4	264.7							
RM5		39.9	134.8	178.6	220.4	264.7	264.7	264.7	264.7	264.7			
RM6							39.9	134.8	178.6	220.4	264.7		
RM10							39.9	134.8	178.6	220.4	264.7		

(RA6) Rehabilitation area 6

				Post-mining	g land uses	(PMLU)					
Rehabilitation ar	ea						RA6				
Relevant activitie	es			Previously w	Previously wooded infrastructure areas (infrastructure, haul roads, offices, stockpiles, train load- out, rail loop CHPP, MIA and magazine)						
Total rehabilitati	on area size (h	a)		398.7							
Commencement	of first milesto	one: RM1		1-Aug-32							
PMLU				N	Native ecosystems (RE11.9.2, 11.5.9, 11.5.3, 11.10.1, 11.10.3, and 11.4.8)						
Date area is available	31/07/32	31/07/33	31/07/34	31/07/35	10/12/36	10/12/37	10/12/44	10/12/45	10/12/46		
Cumulative area available (ha)	99.7	199.4	299.1	398.7	398.7	398.7	398.7	398.7	398.7		
Milestone completed by	10/12/33	10/12/34	10/12/35	10/12/36	10/12/37	10/12/44	10/12/45	10/12/46	10/12/47		
Milestone Reference				C	umulative are	a achieved (ha	a)				
RM1	99.7	199.4	299.1	398.7							
RM2	99.7	199.4	299.1	398.7							
RM3	99.7	199.4	299.1	398.7							
RM4		99.7	199.4	299.1	398.7						
RM5		99.7	199.4	299.1	398.7						
RM7						99.7	199.4	299.1	398.7		
RM9						99.7	199.4	299.1	398.7		

(RA7) Rehabilitation area 7

				Post-mining	g land uses	(PMLU)					
Rehabilitation ar	ea						RA7				
Relevant activitie	es				Pre	viously cleared	infrastructure	areas (haul ro	ads)		
Total rehabilitati	on area size (h	a)			68.0 ha						
Commencement	Commencement of first milestone: RM1				1-Aug-35						
PMLU					Low-intensity cattle grazing						
Date area is available	31/07/35	10/12/36	10/12/37								
Cumulative area available (ha)	68	68	68								
Milestone completed by	10/12/36	10/12/37	10/12/47								
Milestone Reference				C	Cumulative are	ea achieved (ha	a)				
RM1	68										
RM2	68										
RM3	68										
RM4		68									
RM5		68									
RM6			68								
RM10			68								

(RA8) Rehabilitation area 8

				Post-minin	Post-mining land uses (PMLU)								
Rehabilitation ar	ea						RA8						
Relevant activitie	es				Water ma	nagement infi	rastructure in p	oreviously woo	ded areas				
Total rehabilitati	on area size (h	a)		14.1 ha									
Commencement	of first milesto	one: RM1		1-Aug-32									
PMLU				Native ecos	Native ecosystems - non-riparian (RE11.9.2, 11.5.9, 11.5.3, 11.10.1, 11.10.3,11.4.8, and 11.3.25)								
Date area is available	31/07/32	10/12/33	10/12/34										
Cumulative area available (ha)	14.1	14.1	14.1										
Milestone completed by	10/12/33	10/12/34	10/12/44										
Milestone Reference				(Cumulative are	a achieved (ha	a)						
RM1	14.1												
RM2	14.1												
RM3	14.1												
RM4		14.1											
RM5		14.1											
RM7			14.1										
RM9			14.1										

(RA9) Rehabilitation area 9

				Post-mining land uses (PMLU)						
Rehabilitation ar	ea			RA9						
Relevant activitie	es			Water management infrastructure in previously cleared areas						
Total rehabilitati	on area size (h	a)		10.1 ha						
Commencement	of first milesto	one: RM1		1-Aug-32						
PMLU				Low-intensity cattle grazing						
Date area is available	31/07/32	10/12/32	10/12/33							
Cumulative area available (ha)	10.1	10.1	10.1							
Milestone completed by	10/12/32	10/12/33	10/12/43							
Milestone Reference				Cumulative area achieved (ha)						
RM1	10.1									
RM2	10.1									
RM3	10.1									
RM4		10.1								
RM5		10.1								
RM6			10.1							
RM10			10.1							

(RA10) Rehabilitation area 10

				Post-mining	g land uses	(PMLU)				
Rehabilitation ar	ea						RA10			
Relevant activitie	es				Hi	ghwall Mining	Area (bench, d	ams, ex-pit W	RD)	
Total rehabilitati	on area size (h	a)		266.1 ha						
Commencement	of first milesto	one: RM1		1-Aug-25						
PMLU				Native ecosystems - non-riparian (RE11.10.1 and 11.10.3)						
Date area is available	31/07/25	10/12/26	10/12/27							
Cumulative area available (ha)	266.1 (48.0)*	266.1 (48.0)*	266.1 (48.0)*							
Milestone completed by	10/12/26	10/12/27	10/12/37							
Milestone Reference				c	umulative are	ea achieved (ha	a)			
RM1	266.1									
RM2	266.1									
RM3	266.1									
RM4		266.1								
RM5		266.1								
RM7			266.1							
RM9			266.1							

^{*266.1}ha is the disturbance area of the entire highwall trial area (including all underground panels). 48ha is the surface disturbance area associated with the highwall trial area.

Rehabilitation area milestones

Milestone	Rehabilitation	
reference	milestone	Milestone criteria
RM1	Infrastructure decommissioning and removal (RA6, RA7, RA8, RA9 and RA10)	With the exception of any infrastructure to remain as part of the post-mining land use (PMLU) or where infrastructure is agreed to be retained by the landholder as evidenced by a signed landholder agreement, the following are complete: RM1.1 All services disconnected, terminated and removed; RM1.2 All hardstand, concrete areas and road materials (bitumen, gravel) removed; RM1.3 All pipelines (above- and below- ground) drained and removed; RM1.4 All fencing that is not part of the post mining land use (PMLU) removed; RM1.5 All buildings demolished and removed; RM1.6 All machinery and equipment removed; RM1.7 All surface water drainage infrastructure that is not required in the PMLU is removed; RM1.8 All rubbish removed; RM1.9 All waste is to be transported, disposed of, and handled in accordance with relevant waste legislature; and RM1.10 All drifts, shafts, tunnels, boreholes, and other openings to be sealed, and are geotechnically stable and
		certified by an appropriately qualified person (AQP).
RM2	Remediation of contaminated land (RA4, RA5, RA6, RA7, RA8, RA9 and RA10)	 RM2.1 Detailed site investigation report, as required under the <i>Environmental Protection Act 1994</i> (EPA 1994), completed; RM2.2 All contamination is remediated or removed from site; RM2.3 Any contamination removed from site has been removed in accordance with relevant regulations; and RM2.4 A contaminated land investigation document has been prepared by an approved auditor, containing a site suitability statement that states that land is not contaminated and is suitable to achieve the PMLU.

		RM3.1 All earthworks except topsoil handling and placement are complete;
		RM3.2 Subsoil of a suitable quality, as signed-off by an AQP, has been applied, spread and compacted over RA2 (in-pit dumps) to the specified depth (minimum of 0.3 m) and design specifications;
		RM3.3 All erosion and sediment control systems have been installed as per the construction design and are functioning properly as verified by an AQP;
		RM3.4 The final landform surveyed is to be constructed as per the approved design plan;
		RM3.5 Batters do not exceed a maximum slope of 15% and are stable as demonstrated by erosion modelling;
		RM3.6 All areas of substantial surface cracking (vertosol soil types) or subsidence are remediated and no associated effects of erosion or changed surface water flow paths are evident;
	Landform development and reshaping/reprofiling	RM3.7 Areas of surface ponding are remediated by re-profiling and ripping to be free draining;
RM3	(RA1, RA2, RA3, RA4,	RM3.8 All rehabilitation and associated works are to have 'as-constructed' plans prepared;
	RA5, RA6, RA7, RA8, RA9 and RA10)	RM3.9 All pits are backfilled and are certified as geotechnically stable by an AQP;
		RM3.10 Post-closure drainage channels are reinstated with similar geometry and vegetation characteristics to pre-mining drainage channels. This includes:
		a) Pre-mining channel longitudinal slope and geometry to be reinstated; and
		 b) Channel and floodplain to function as a natural drainage line including similar geomorphic and vegetation characteristics to pre-mining conditions;
		RM3.11 Permanent drainage channels to be designed in accordance with the Guideline: Works that interfere with water in a watercourse for a resource activity— watercourse diversions authorised under the <i>Water Act 2000</i> ; and
		RM3.12 All drainage channels and associated works are to have 'as-constructed' plans prepared.

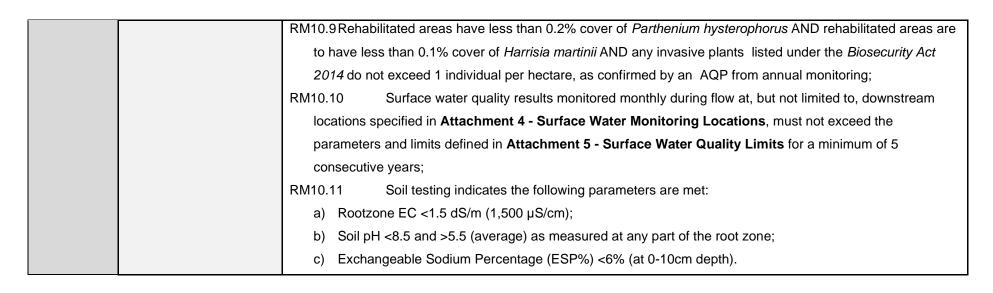
		RM4.1	Any erosion classified as 'moderate' or 'severe' as defined in Attachment 1 - Erosion classification framework, that occurs after the achievement of RM3 , has been remediated prior to topsoil application;	
		RM4.2	All substantial surface cracks or subsidence evident after the achievement of RM3, have been remediated prior to topsoil application;	
		RM4.3	Areas of ponding that persist after the achievement of RM3 have been remediated and are free draining prior to topsoil application;	
		RM4.4	Soil health and suitability is assessed and documented by an AQP to confirm topsoil is suitable for the PMLU and target vegetation establishment;	
RM4	Surface preparation (RA1, RA2, RA3, RA4, RA5, RA6, RA7, RA8, RA9 and RA10)	RM4.5	Prior to topsoil application, an assessment of the need for soil amelioration has been undertaken and soil ameliorants such as fertiliser, gypsum and/or organic matter have been applied at rates determined by an AQP;	
		RM4.6	A minimum of 0.25 m of topsoil suitable for the PMLU has been placed over all areas (except for RA10).	
		RM4.7 Topsoil (equivalent to a depth of 0.15 m) has been mixed with crushed rock to achieve a final d 0.25m and applied to RA10 as per final design specifications;		
		RM4.8	Organic mulch is applied at a rate of at least 5t/ha of hay or organic material on all slopes;	
		RM4.9	Topsoil to meet the following suitability targets:	
			a) pH in the range of 5.5 - 8.5 (average);b) Electrical Conductivity (EC) ≤1.5 dS/m (1,500 μS/cm); and	
			c) Exchangeable sodium percentage (ESP) <6%.	
		RM5.1	Seeding is completed at an average rate of: a) Grazing PMLU - 0.25 kg/ha for trees and shrubs, 13-15 kg/ha for grasses and 13-15 kg/ha for sterile cover crops;	
RM5	Revegetation (RA1, RA2, RA3, RA4, RA5, RA6, RA7, RA8, RA9, RA10)		 b) Native ecosystem PMLU - 2-3 kg/ha for trees and shrubs, 9-11 kg/ha for grasses and 8-10 kg/ha for sterile cover crops; and c) Native ecosystem – riparian PMLU – 2-3 kg/ha for trees and shrubs, 13-15 kg/ha for grasses and 13-15 kg/ha for sterile cover crops; 	
		RM5.2	With the exception of a non-permanent cover crop species, the seed mix to satisfy RM5.1 contains only those species listed in Attachment 2 – Seed Mix Species List for the relevant PMLU and reflect the	

			regional ecosystem distribution spatially shown in Figure 4 - Spatial extent of regional ecosystems to be established post-mining;
			Vegetation groundcover >40%;
		RM5.4	Any species not establishing after seeding (as identified 12 months after seeding) have been planted as tubestock in RA2, RA3 and RA4 at a density suitable to establish the tree cover and shrub cover of the relevant PMLU; and
		RM5.5	Supplementary seeding and tubestock planting completed within one year of sites failing to achieve vegetation establishment on initial attempt.
		RM6.1	Perennial pasture cover >50%;
		RM6.2	Rehabilitated areas are to have less than 0.2% cover of <i>Parthenium hysterophorus</i> AND rehabilitated areas are to have less than 0.1% cover of <i>Harrisia martinii</i> AND any invasive plants listed under the <i>Biosecurity Act 2014</i> are not to exceed densities of 1 individual per hectare, as confirmed by an AQP from annual monitoring;
		RM6.3	All corrective actions recommended by an AQP in response to erosion or deficiencies in vegetation cover criteria have been implemented;
		RM6.4	Rehabilitated areas are to have a land suitability class for cattle grazing of 3 or lower;
RM6	Land is suitable for the commencement of	RM6.5	No active rill or gully erosion deeper than 30 cm present as stated in Attachment 1 - Erosion classification framework;
	grazing (RA7 and RA9)	RM6.6	Trees of the target species, as identified in Attachment 2 – Seed Mix Species List are, on average, at least 4 m tall;
		RM6.7	Stock water sources have been installed and meet the approved water criteria for stock use (EC <7800 μ S/cm);
		RM6.8	Stock fencing installation is complete; and
		RM6.9	Rehabilitation is non-polluting of surface water and achieves surface water runoff water quality criteria of: a) pH: 6.5-8.5; b) TSS <110 mg/L; and c) EC: <310 µS/cm.

		RM7.1	Rehabilitated areas are to have less than 0.2% cover of <i>Parthenium hysterophorus</i> AND rehabilitated areas are to have less than 0.1% cover of <i>Harrisia martinii</i> AND any invasive plants listed under the <i>Biosecurity Act 2014</i> are not to exceed densities of 1 individual per hectare, as confirmed by an AQP from annual monitoring;
		RM7.2	Vegetation groundcover >50%;
		RM7.3	A BioCondition assessment is undertaken by an AQP using the methodology outlined in the latest version of the Queensland Herbarium's 'BioCondition Assessment Manual';
RM7	Establishment of target vegetation in non-riparian areas. (RA1, RA4, RA6, RA8 and	RM7.4	A rehabilitation performance assessment completed under RM7.3 achieves a score of at least 40/80 of the reference site based on the benchmark criteria in Attachment 3 – BioCondition Benchmark Criteria for the relevant native ecosystem PMLU;
	RA10)	RM7.5	Rehabilitation is non-polluting of surface water and achieves water quality criteria of: a) pH: 6.5-8.5; b) TSS 110 mg/L; and c) EC: <310 µS/cm;
		RM7.6	Soil testing indicates the following parameters are met: a) Rootzone EC <1.5 dS/m (1,500 µS/cm); b) Soil pH <8.5 and >5.5 (average) as measured at any part of the root zone; c) Exchangeable Sodium Percentage (ESP%) <6% (at 0-10cm depth).
	Establishment of target	RM8.1	Rehabilitated areas are to have less than 0.2% cover of <i>Parthenium hysterophorus</i> AND rehabilitated areas are to have less than 0.1% cover of <i>Harrisia martinii</i> AND any invasive plants listed under the <i>Biosecurity Act 2014</i> are to be <1 individual per hectare, as confirmed by an AQP from annual monitoring;
RM8	vegetation in riparian areas (RA3)	RM8.2	Vegetation groundcover > 50%;
	aleas (NAS)	RM8.3	Eucalyptus camaldulensis is to constitute 33% of the total basal area of woody vegetation;
		RM8.4	A BioCondition assessment is undertaken by an AQP using the methodology outlined in the latest version of the Queensland's Herbarium 'BioCondition Assessment Manual';

		RM8.5	A rehabilitation performance assessment completed under RM8.4 must achieve a score of 40/80 of the reference site based on the benchmark criteria in Attachment 3 – BioCondition Benchmark Criteria for the native ecosystem - riparian PMLU (RE11.3.25);
			Rehabilitation is non-polluting of surface water and achieves water quality criteria of: a) pH: 6.5-8.5; b) TSS 110 mg/L; and c) EC: <310 µS/cm;
		RM8.7	Soil testing indicates the following parameters are met: a) Rootzone EC <1.5 dS/m (1,500 µS/cm); b) Soil pH <8.5 and >5.5 (average) as measured at any part of the root zone; c) Exchangeable Sodium Percentage (ESP%) <6% (at 0-10cm depth).
		RM9.1	All corrective actions recommended by an AQP in response to erosion or deficient vegetation cover have been implemented;
		RM9.2	No evidence of erosion classified as 'moderate' or 'severe' as defined by Attachment 1 - Erosion classification framework;
		RM9.3	An AQP has certified that the final landform is geotechnically stable;
	Achievement of native	RM9.4	Native ecosystems are to be substantially established spatially as per Figure 4 - Spatial extent of regional ecosystems to be established post-mining for the relevant PMLU;
RM9	vegetation land use with a stable condition (RA1, RA3, RA4, RA6, RA8	RM9.5	A BioCondition assessment has been undertaken by an AQP using the methodology outlined in the latest version of the Queensland Herbarium's 'BioCondition Assessment Manual';
	and RA10)	RM9.6	A rehabilitation performance assessment completed under RM9.5 achieves a score of 60/80 based on the benchmark criteria in Attachment 3 – BioCondition Benchmark Criteria for the relevant PMLU;
		RM9.7	Groundcover is to remain above 80% on all slopes with a gradient higher than 10%, and 50% on slopes with a gradient lower than 10%;
		RM9.8	Erosion monitoring has been completed and the average erosion rate is <5 t/ha/year;
		RM9.9	No active rill or gully erosion deeper than 30cm present;

		RM9.10 Rehabilitated areas have less than 0.2% cover of <i>Parthenium hysterophorus</i> AND rehabilitated areas less than 0.1% cover of <i>Harrisia martinii</i> AND any invasive plants listed under the <i>Biosecurity Act 2014</i> are not to exceed 1 individual per hectare, as confirmed by an AQP from annual monitoring;
		RM9.11 At least 60% of established target species show natural recruitment;
		RM9.12 Free draining landform and no cracks greater than 0.15 m deep;
		RM9.13 The extent and frequency of surface cracking and ponding of the mined land is within 10% of that measured in adjacent unmined land;
		RM9.14 Surface water quality results monitored monthly during flow at, but not limited to, downstream locations specified in Attachment 4 - Surface Water Monitoring Locations , must not exceed the parameters and limits defined in Attachment 5 - Surface Water Quality Limits for a minimum of 5 consecutive years;
		RM9.15 Soil testing indicates the following parameters are met:
		 a) Rootzone EC <1.5 dS/m (1,500 μS/cm); b) Soil pH <8.5 and >5.5 (average) as measured at any part of the root zone;
		c) Exchangeable Sodium Percentage (ESP%) <6% (at 0-10cm depth).
		RM10.1 All corrective actions recommended by an AQP in response to erosion or deficient vegetation cover have
		been implemented;
		RM10.2 No evidence of erosion classified as 'moderate' or 'severe' as defined by Attachment 1 - Erosion
		classification framework;
	Achievement of cattle	RM10.3An AQP has certified that the final landform is geotechnically stable;
RM10	grazing land use with a	RM10.4The land suitability class of rehabilitated land is to be 3 or lower for cattle grazing;
	stable condition (RA2, RA5, RA7 and RA9)	RM10.5 >6 species of perennial pasture species present and perennial grass cover >30%;
	,	RM10.6 Groundcover is to remain above 80% on all slopes with a gradient higher than 10%, and 70% on slopes
		with a gradient lower than 10%;
		RM10.7 Erosion monitoring has been completed and the average erosion rate is <5 t/ha/year;
		RM10.8No active rill or gully erosion deeper than 30 cm present;



Attachments

Attachment 1 - Erosion classification framework

Erosion classification	Minor	Moderate	Severe		
Sheet erosion	Shallow soil deposits downslope.	Partial exposure of roots; moderate soil deposits downslope.	Loss of surface horizon; subsoil exposure; root exposure; substantial soi deposits downslope.		
Rill/gully erosion	<15 rills and <0.3m deep	15-30 rills and <0.3m deep	>30 rills and/or any >0.3m deep		
Tunnel erosion	Absent	Absent	Present		
Mass movement	Absent	Absent	Present		

Source: NCST (2009) Australian Soil and Land Survey Field Handbook, 3rd edition. The National Committee on Soil and Terrain. CSIRO Publishing, Collingwood, Australia.

Attachment 2 - Seed Mix Species List

This attachment articulates the list of species which are permitted to be included in the seed mix for Rehabilitation Areas (RAs). For RAs, the list of species is further specific to the PMLU to be achieved.

For RAs, the seed mix should be selected and apportioned with appreciation for the BioCondition benchmarks at later milestones. Hence, the proportion of each species (kg/ha) within the seed mix should reflect the relative cover and frequency of the relevant Regional Ecosystems (REs) Technical Description (https://publications.gld.gov.au/dataset/re-technical-descriptions).

Despite introduced species occurring in the RE Technical Descriptions (due to data being collected at disturbed sites or poor condition sites), introduced species must <u>not</u> be included in the seed mix. Finally, the seed mix must <u>not</u> include Indian Couch *Bothriochloa pertusa* or *Seca Stylosanthes* spp, both of which have significant impacts on surrounding native remnant vegetation.

Table 1. Seed Mix Species List

11.4.8 - Eucalyptus cambageana woodland to open forest with Acacia harpophylla or A. argyrodendron on Cainozoic clay plains

Trees

Dominant: Acacia harpophylla, Eucalyptus cambageana

Frequent: Eucalyptus cambageana, Acacia harpophylla, Eucalyptus populnea, Eucalyptus thozetiana, Terminalia oblongata subsp. Oblongata, Eremophila mitchellii, Lysiphyllum carronii

Shrubs

Dominant: Geijera parviflora, Acacia harpophylla, Eremophila mitchellii, Alectryon diversifolius, Carissa ovata

Frequent. Eremophila mitchellii, Acacia harpophylla, Alectryon diversifolius, Carissa ovata, Atalaya hemiglauca, Flindersia dissosperma, Geijera parviflora, Apophyllum anomalum, Alphitonia excelsa, Capparis lasiantha, Clematicissus opaca, Enchylaena tomentosa, Eucalyptus cambageana, Terminalia oblongata

Ground

Dominant: Chloris ventricose, Enteropogon ramosus, Sporobolus scabridus, Paspalidium caespitosum, Trianthema triquetra

Frequent Grasses: Sporobolus caroli, Enteropogon acicularis, Enteropogon ramosus, Cyperus gracilis, Eragrostis lacunaria, Sporobolus scabridus, Aristida personata, Chloris ventricose, Dactyloctenium radulans, Enneapogon lindleyanus, Paspalidium caespitosum, Ancistrachne uncinulata, Aristida indet., Aristida jerichoensis, Astrebla squarrosa, Cymbopogon refractus, Cyperus indet., Eriochloa pseudoacrotricha, Fimbristylis dichotoma, Heteropogon contortus, Panicum effusum, Paspalidium constrictum, Paspalidium distans

11.5.3 - Eucalyptus populnea +/- E. melanophloia +/- Corymbia clarksoniana woodland on Cainozoic sand plains and/or remnant surfaces

<u>Trees</u>

Dominant: Eucalyptus populnea, Eucalyptus melanophloia

Frequent: Eucalyptus populnea Eucalyptus melanophloia Eucalyptus brownii, Corymbia clarksoniana, Eucalyptus crebra, Ventilago viminalis, Eremophila mitchellii

Shrubs

Dominant: Eremophila mitchellii Erythroxylum australe, Grewia latifolia

Frequent: Eremophila mitchellii, Erythroxylum australe, Grewia latifolia, Acacia excelsa, Atalaya hemiglauca, Carissa ovata, Eucalyptus populnea, Acacia sericophylla, Archidendropsis basaltica, Capparis lasiantha,

Cassia brewsteri, Denhamia cunninghamii, Eucalyptus brownii, Eucalyptus melanophloia, Flindersia dissosperma, Lysiphyllum carronii, Psydrax oleifolia, Carissa lanceolata

Ground

Dominant: Themeda triandra, Aristida calycina, Chrysopogon fallax, Fimbristylis dichotoma

Frequent Grasses: Chrysopogon fallax, Fimbristylis dichotoma, Heteropogon contortus, Aristida calycina, Digitaria brownii, Panicum effusum, Themeda triandra, Cyperus fulvus, Dichanthium sericeum, Eragrostis lacunaria, Eragrostis sororia, Aristida jerichoensis, Bothriochloa decipiens, Bothriochloa decipiens var. decipiens, Cymbopogon bombycinus, Cyperus gracilis, Digitaria ammophila, Enneapogon lindleyanus, Enneapogon virens, Eragrostis brownii, Eragrostis leptostachya, Eulalia aurea, Sporobolus caroli, Tragus australianus, Triodia pungens

11.10.1 - Corymbia citriodora woodland on coarse-grained sedimentary rocks

Trees

Dominant: Corymbia citriodora subsp. Citriodora, Corymbia citriodora subsp. Variegate, Eucalyptus crebra

Frequent: Corymbia citriodora subsp. Variegate, Eucalyptus crebra, Corymbia citriodora subsp. Citriodora, Corymbia citriodora, Angophora leiocarpa, Eucalyptus fibrosa subsp. Nubilis, Eucalyptus longirostrata, Eucalyptus melanophloia

Shrubs

Dominant: Acacia leiocalyx subsp. Leiocalyx, Alphitonia excelsa

Frequent: Acacia leiocalyx subsp. leiocalyx, Alphitonia excelsa, Corymbia citriodora subsp. Variegate, Eucalyptus crebra, Petalostigma pubescens, Acacia longispicata

Ground

Dominant: Cleistochloa subjuncea, Aristida indet., Eremochloa bimaculata, Arundinella nepalensis, Themeda triandra

Frequent Grasses: Panicum effusum, Cymbopogon refractus, Arundinella nepalensis, Eremochloa bimaculata, Themeda triandra, Entolasia stricta, Fimbristylis dichotoma, Aristida caput-medusae, Scleria sphacelate, Aristida indet., Eragrostis elongata, Aristida ramosa, Cleistochloa subjuncea, Aristida queenslandica, Cyperus gracilis, Heteropogon contortus, Digitaria diffusa, Digitaria indet., Scleria mackaviensis, Chrysopogon fallax, Paspalidium criniforme, Digitaria breviglumis, Eulalia aurea, Setaria surgens, Sporobolus elongatus, Aristida calycina var. calycina, Aristida queenslandica var. queenslandica, Bothriochloa decipiens var. decipiens

11.10.3 - Acacia catenulata or A. shirleyi open forest on coarse-grained sedimentary rocks. Crests and scarps

Trees

Dominant: Eucalyptus crebra, Acacia shirleyi, Alphitonia excelsa

Frequent: Eucalyptus crebra, Corymbia citriodora, Acacia shirleyi

Shrubs

Dominant: Acacia shirleyi, Alphitonia excelsa

Frequent: Alphitonia excelsa, Acacia shirleyi, Alstonia constricta, Erythroxylum sp. (Splityard Creek L.Pedley 5360), Erythroxylum australe

Ground

Dominant: Cleistochloa subjuncea Scleria sphacelate, Entolasia stricta, Eragrostis lacunaria, Thyridolepis xerophila

Frequent: Aristida caput-medusae, Panicum effusum, Aristida queenslandica var. dissimilis, Entolasia stricta, Eragrostis lacunaria, Cleistochloa subjuncea Scleria sphacelate, Thyridolepis xerophila, Digitaria parviflora Eragrostis sororia, Setaria dielsii, Aristida gracilipes, Aristida jerichoensis var. subspinulifera, Cymbopogon refractus Digitaria ramularis, Paspalidium distans, Paspalidium gracile, Aristida jerichoensis var. jerichoensis, Calyptochloa gracillima subsp. gracillima, Cyperus gracilis, Digitaria breviglumis, Schoenus kennyi

11.5.9 - Eucalyptus crebra and other Eucalyptus spp. and Corymbia spp. woodland on Cainozoic sand plains and/or remnant surfaces

Trees

Dominant: Eucalyptus crebra, Corymbia clarksoniana, Acacia leptostachya, Bursaria incana, Petalostigma banksii

Frequent: Eucalyptus crebra, Corymbia clarksoniana, Casuarina cristata¹, Petalostigma pubescens, Acacia cowleana, Acacia leptostachya, Alphitonia pomaderroides Antidesma parvifolium, Bursaria incana, Gardenia indet., Geijera salicifolia Grevillea glauca, Larsenaikia ochreata, Petalostigma banksii Siphonodon indet.

Shrubs

Dominant: Acacia conferta, Acacia disparrima subsp. Calidestris, Acacia cowleana, Gardenia indet., Petalostigma pubescens, Grewia retusifolia Petalostigma banksia, Eucalyptus crebra, Persoonia falcata

Frequent: Erythroxylum austral, Acacia conferta, Acacia cowleana, Acacia disparrima subsp. calidestris, Acacia holosericea, Alphitonia pomaderroides, Breynia oblongifolia, Coelospermum reticulatum, Gardenia indet., Grevillea parallela, Petalostigma pubescens, Eucalyptus crebra, Grewia retusifolia, Acacia leptostachya, Corymbia clarksoniana, Indigofera australis, Persoonia falcata, Petalostigma banksia

Ground

Dominant: Eremochloa bimaculate, Brunoniella acaulis, Desmodium brachypodum, Aristida holathera var. holathera

Frequent Grasses: Alloteropsis semialata Aristida calycina var. calycina, Chrysopogon fallax, Eragrostis spartinoides, Eremochloa bimaculata Panicum effusum, Ancistrachne uncinulata, Aristida holathera var. holathera, Calyptochloa cylindrosperma, Ectrosia indet., Heteropogon contortus, Mnesithea Formosa, Paspalidium indet., Scleria brownii, Themeda triandra

11.9.2 - Eucalyptus melanophloia +/- E. orgadophila woodland on fine-grained sedimentary rocks

Trees

Dominant: Eucalyptus orgadophila, Eucalyptus melanophloia

Frequent: Eucalyptus melanophloia Eucalyptus orgadophila, Acacia excelsa, Angophora subvelutina, Brachychiton populneus, Brachychiton populneus subsp. Populneus, Corymbia citriodora, Corymbia erythrophloia, Corymbia trachyphloia, Eremophila mitchellii, Eucalyptus populnea, Lysiphyllum carronii

Shrubs

Dominant: Carissa ovata Archidendropsis basaltica, Alectryon diversifolius, Ehretia membranifolia

Frequent: Alectryon diversifolius, Archidendropsis basaltica, Carissa ovata, Ehretia membranifolia, Atalaya hemiglauca, Breynia oblongifolia, Denhamia cunninghamii, Dodonaea filifolia, Eremophila mitchellii,

¹ Casuarina cristata is not listed in the technical description for 11.5.9; however, it has been included as it occurs locally and is an important species for the Glossy Black-cockatoo.

Erythroxylum austral, Eucalyptus melanophloia, Geijera parviflora, Hovea longipes, Petalostigma pubescens, Senna indet., Xanthorrhoea glauca subsp. glauca

Ground

Dominant: Aristida calycina var. calycina, Enneapogon lindleyanus, Bothriochloa bladhii, Aristida indet.

Frequent Grasses: Enneapogon lindleyanus, Heteropogon contortus, Cymbopogon refractus, Themeda triandra, Ancistrachne uncinulata, Aristida calycina var. calycina, Aristida indet., Bothriochloa bladhii, Bothriochloa decipiens var. decipiens, Chloris ventricose, Cyperus indet., Enneapogon virens, Eragrostis lacunaria, Eulalia aurea, Panicum effusum, Paspalidium indet., Abildgaardia ovata, Aristida acuta, Aristida caput-medusae, Aristida holathera var. holathera, Aristida latifolia, Aristida leptopoda, Aristida personata, Bothriochloa bladhii subsp. bladhii, Bothriochloa ewartiana, Bulbostylis barbata, Chloris divaricate, Cyperus bifax, Cyperus gilesii, Cyperus gracilis, Dactyloctenium radulans Dichanthium sericeum subsp. sericeum, Digitaria indet., Enneapogon indet., Enneapogon polyphyllus, Enteropogon acicularis, Eragrostis indet., Eragrostis sororia, Eriochloa crebra, Eriochloa pseudoacrotricha, Heteropogon indet., Imperata cylindrica, Microlaena stipoides, Panicum decompositum, Paspalidium criniforme, Paspalidium distans, Paspalidium globoideum, Paspalidium gracile, Sarga leiocladum, Scleria brownii, Sporobolus caroli, Sporobolus creber, Themeda avenacea, Tragus australianus, Urochloa foliosa, Urochloa indet.

11.3.25 - Eucalyptus tereticornis or E. camaldulensis woodland fringing drainage lines

Trees

Dominant: Eucalyptus camaldulensis, Eucalyptus tereticornis, Corymbia tessellaris

Frequent: Eucalyptus tereticornis, Eucalyptus camaldulensis, Corymbia tessellaris, Angophora floribunda, Eucalyptus coolabah, Eucalyptus populnea, Acacia salicina, Acacia stenophylla

Shrubs

Frequent: Acacia salicina, Ficus opposite, Alphitonia excelsa, Melaleuca trichostachya

Ground

Dominant: Arundinella nepalensis, Heteropogon contortus, Themeda triandra, Lomandra longifolia

Frequent grasses: Cyperus gracilis, Heteropogon contortus, Dichanthium sericeum subsp. sericeum, Paspalidium distans, Arundinella nepalensis, Bothriochloa bladhii subsp. bladhii, Cyperus indet., Paspalidium jubiflorum, Themeda triandra, Aristida personata, Eriochloa crebra, Chrysopogon filipes, Dichanthium sericeum, Eriochloa procera, Sporobolus mitchellii, Capillipedium spicigerum, Eulalia aurea, Imperata cylindrica, Leptochloa digitata, Panicum effusum, Anthosachne scabra, Bothriochloa bladhii, Cymbopogon refractus, Eragrostis leptostachya, Panicum laevinode, Sporobolus creber, Urochloa foliosa

Low-intensity grazing

Grasses

Ancistrachne uncinate

Bothriochloa ewartiana

Chloris divaricate

Chloris ventricose

Cymbopogon refractus

Dichanthium sericeum

Themeda triandra

Japanese Millet - sterile hybrid

Silk Sorghum

Attachment 3 - BioCondition Benchmark Criteria

This attachment articulates the benchmark criteria to be achieved for each assessable attribute. The benchmark criteria for each RA is determined by the corresponding PMLU. Benchmark criteria and assessable attributes are derived from the Queensland Government's BioCondition benchmark database².

Table 1. Pre-mining Regional ecosystems references – Native ecosystem

Relevant PMLU	Native Vegetation																	
BioCondition	11.4.8				11.5.3			11.9.2		11.10.1		11.10.3			11.5.9			
Assessable Attributes	40/80	60/80	80/80	40/80	60/80	80/80	40/80	60/80	80/80	40/80	60/80	80/80	40/80	60/80	80/80	40/80	60/80	80/80
Recruitment (tree species)	1	2	3	3	4	6	1	1	2	2	3	4	1	2	3	1	2	3
Non-native plant cover (%)	max. 10	max. 5	0	max. 10	max. 5	0	max. 10	max. 5	0	max. 10	max. 5	0	max. 10	max. 5	0	max. 10	max. 5	0
Tree (native) species richness*	1	2	3	3	4	6	1	1	2	2	3	4	1	2	3	1	2	3
Shrub (native) species richness*	5	7	10	3	4	6	5	7	10	2	3	4	2	3	4	3	4	6
Grass (native) species richness*	4	7	9	3	4	6	3	5	7	4	7	9	3	5	7	4	7	9
Forb/other (native) species richness	3	5	7	5	7	10	6	9	12	8	13	17	4	7	9	5	8	11
Tree canopy cover (%)	8	13	17	8	12	16	7	11	15	12	18	24	7	11	15	12	19	25
Native perennial grass cover (%)	10	15	20	9	14	19	9	13	18	8	12	16	11	17	23	13	19	26
Litter and other vegetation cover (%)	18	28	37	10	15	20	15	22	30	25	37	50	16	24	32	15	22	30

^{*}Species richness must be based on species that occur in the RE technical description (refer Attachment 2).

² Source: <u>https://www.qld.gov.au/environment/plants-animals/biodiversity/benchmarks</u>

Table 2. Pre-mining Regional ecosystems references – Native ecosystem riparian

Relevant PMLU	Native Vegetation – Riparian						
BioCondition Assessable Attributes	11.3.25						
	40/80	60/80	80/80				
Recruitment (tree species)	2	3	4				
Non-native plant cover (%)	max. 10	max. 5	0				
Tree (native) species richness*	2	3	4				
Shrub (native) species richness*	2	3	4				
Grass (native) species richness*	4	6	8				
Forb/other (native) species richness	6	10	13				
Tree canopy cover (%)	17	25	34				
Native perennial grass cover (%)	17	26	35				
Litter and other vegetation cover (%)	10	16	21				

^{*}Species richness must be based on species that occur in the RE technical description (refer Attachment 2).

Attachment 4 - Surface Water Monitoring Locations

Station	Previous	Catchment			Description
ID	Station ID	Area	(GDA2020)	(GDA2020)	
Upstream	sites				
DL2_US	N/A	Boomerang Creek	22.290841264° S	148.154357187° E	Drainage line 2 upstream of the highwall mining area
DL3_US	N/A	Boomerang Creek	22.305612596° S	148.192716185° E	Drainage line 3 upstream of the haul road
DL4_US	N/A	Boomerang Creek	22.323035473° S	148.200252458° E	Drainage line 4 at the upstream mining lease boundary
DL6_US	N/A	East Creek	22.339508200° S	148.207957289° E	Drainage line 6 at the upstream mining lease boundary
DL7_US	N/A	East Creek	22.347211456° S	148.209392813° E	Drainage line 7 at the upstream mining lease boundary
HCN_US	N/A	Hughes Creek	22.370485469° S	148.226638033° E	Hughes Creek north tributary approximately 5.5 km upstream of Saraji Road
HC_US	VSW5	Hughes Creek	22.395927439° S	148.224656137° E	Hughes Creek approximately 2.8 km upstream of Saraji Road
DL8_US	N/A	Hughes Creek	22.395784122° S	148.251629364° E	Drainage line 8 approximately 2.2 km upstream of Saraji Road
BC1_US	VSW6	Hughes Creek	22.411388907° S	148.269449617° E	Barrett Creek upstream of Saraji
Downstrea	am sites				
DD1_US	VSW1	Boomerang Creek	22.276596290° S	148.174514955° E	Diversion bund approximately
DD1_DS	VSW2	Boomerang Creek	22.301050508° S	148.195240117° E	Drainage line 2, downstream of the confluence of existing diversion drain
DL2_DS	VSW11	Boomerang Creek	22.298264498° S	148.189625245° E	Drainage line 2 upstream of confluence of existing diversion drain

DL3_DS	VSW3	Hughes Creek	22.306311857° S	148.194663612° E	Minor drainage line, upstream of confluence of Drainage Line 2
DL4_DS	VESW4	Hughes Creek	22.321553686° S	148.200307744° E	Drainage line 4 upstream of the confluence of Boomerang Creek
DL6_DS	VSW9	East Creek	22.334779125° S	148.221868903° E	Drainage line 6, at the downstream mining lease boundary
DL7_DS1	VSW7	East Creek	22.343101091° S	148.231039608° E	Drainage line 7, at the downstream mining lease boundary
HC_DS1	VSW4	Hughes Creek	22.384885209° S	148.266275740° E	Hughes Creek at the downstream mining lease boundary
DL8_DS	VSW10	Hughes Creek	22.388240114° S	148.268093290° E	Drainage line 8 at the downstream mining lease boundary

Attachment 5 - Surface Water Quality Limits

Quality characteristic (units)	Limit	Comment on limit
рН	6.5-8.5	EPP WQO
Electrical Conductivity (µS/cm)	Baseflow: <720 Medium flow: <500 High flow: <250	EPP WQO
Turbidity (NTU)	50	EPP WQO
Suspended Solids (mg/L)	55	EPP WQO
Sulphate as SO4 (mg/L)	25	EPP WQO
Aluminium - dissolved (µg/L)	160	Locally derived
Arsenic - dissolved (μg/L)	13	ANZG 2018
Boron - dissolved (µg/L)	940	ANZG 2018
Cadmium - dissolved (µg/L)	0.2	ANZG 2018
Cobalt - dissolved (µg/L)	1.4	ANZG 2018
Chromium - dissolved (µg/L)	1	ANZG 2018
Copper - dissolved (µg/L)	1.4	ANZG 2018
Lead - dissolved (µg/L)	3.4	ANZG 2018
Mercury – dissolved (μg/L)	0.6	EPP WQO
Molybdenum - dissolved (μg/L)	34	ANZG 2018
Nickel - dissolved (µg/L)	11	ANZG 2018
Selenium - dissolved (µg/L)	5	ANZG 2018
Uranium - dissolved (µg/L)	0.5	ANZG 2018
Vanadium - dissolved (μg/L)	6	ANZG 2018
Zinc - dissolved (µg/L)	8	ANZG 2018
Ammonia (μg/L)	900	ANZG 2018
Nitrate (μg/L)	1100	For aquatic ecosystem protection, based on ambient Qld WQ Guidelines (2006) for Total Nitrate
Total recoverable hydrocarbons (C6-C9) (μg/L)	20	For aquatic ecosystem protection, based on LOR for GCMS
Total recoverable hydrocarbons (C10-C36) (µg/L)	100	For aquatic ecosystem protection, based on LOR for GCMS
Major ions (mg/L) Calcium, chloride, potassium, magnesium, sodium, bicarbonate, carbonate	For interpretation purposes only	
Hardness (mg/L)	For interpretation purposes only	

Notes:

- All metals and metalloids must be measured as 'dissolved' (from analysis of a field filtered sample) and total (unfiltered).
- Limits for metals and metalloids apply to dissolved results.
- Locally derived receiving waters trigger values have been proposed for the Project using the 80th percentile of recorded reference site data.

Attachment 6 - Groundwater Monitoring Locations

Monitoring location	Hydrogeological unit	Latitude	Longitude
MB01^	DLL coal seam	22.333428732° S	148.220070636° E
MB01R*	DLL coal seam	22.333428732° S	148.220070636° E
MB06	Weathered Permian	22.360790237° S	148.247150363° E
MB07	Weathered Permian	22.364540522° S	148.250437058° E
MB08	Weathered Permian	22.357739524° S	148.244501266° E
MB09	DLL coal seam	22.373728533° S	148.258356674° E
MB10	DLL coal seam	22.360862044° S	148.247209269° E
MB11	DLL coal seam	22.350287991° S	148.237375642° E
MB12^	Back Creek Group	22.364028727° S	148.215646464° E
MB12R*	Back Creek Group	22.364028727° S	148.215646464° E
MB14*	TBD	22.384866461° S	148.266362984° E
MB15*	TBD	22.282575366° S	148.151921075° E
MB16*	TBD	22.288394573° S	148.174332028° E
MB17*	TBD	22.340395410° S	148.213732530° E
MB18*	TBD	22.402178167° S	148.262216512° E

GDA2020 MGAz55

^{*} indicates bores to be installed

[^]indicates bore that require replacement

Attachment 7 - Groundwater Quality Limits

Parameter	Unit	Bores	Limit	Comment
pH (field)	pH unit	All bores	5.5 - 8.0	ANZG (2018)
		MB01R^	16,000*	EPP WQO
		MB07	5,791	Site-specific 95th percentile
		MB09	12,007	Site-specific 95th percentile
		MB10	4,102	Site-specific 95th percentile
*Electrical		MB12	22,872	Site-specific 95th percentile
Conductivity	μS/cm	MB12R^	16,000*	EPP WQO
(field)		MB14	16,000*	EPP WQO
		MB15	16,000*	EPP WQO
		MB16	16,000*	EPP WQO
		MB17	16,000*	EPP WQO
		MB18	16,000*	EPP WQO
		MB01R^	398*	EPP WQO
		MB07	707	Site-specific 95th percentile
		MB09	769	Site-specific 95th percentile
		MB10	418	Site-specific 95th percentile
		MB12	874	Site-specific 95th percentile
Sulphate	mg/L	MB12R^	398	EPP WQO
		MB14	398*	EPP WQO
		MB15	398*	EPP WQO
		MB16	398*	EPP WQO
		MB17	398*	EPP WQO
		MB18	398*	EPP WQO
		Dissolved Metals a	nd metalloids	
Aluminium	mg/L	All bores	0.055	ANZG (2018)
Arsenic	mg/L	All bores	0.013	ANZG (2018)
Barium	mg/L	All bores	0.10	Site-specific 95th percentile (grouped)
Boron	mg/L	All bores	0.66	Site-specific 95th percentile (grouped)
Cobalt	mg/L	All bores	0.004	Site-specific 95th percentile (grouped)
Copper	mg/L	All bores	0.0014	ANZG (2018)
Iron	mg/L	MB01R^	0.246*	EPP WQO
	mg/L	MB07	0.46	Site-specific 95th percentile
	mg/L	MB09	0.38	Site-specific 95th percentile
	mg/L	MB10	0.2	Site-specific 95th percentile
	mg/L	MB12	4.94#	Site-specific 95th percentile
	mg/L	MB12R^	0.246*	EPP WQO
	mg/L	MB14	0.246*	EPP WQO
	mg/L	MB15	0.246*	EPP WQO

	mg/L	MB16	0.246*	EPP WQO		
	mg/L	MB17	0.246*	EPP WQO		
	mg/L	MB18	0.246*	EPP WQO		
Lead	mg/L	All bores	0.0034	ANZG (2018)		
Mercury	mg/L	All bores	0.0006	ANZG (2018)		
Molybdenum	mg/L	All bores	0.034	ANZG (2018)		
Selenium	mg/L	All bores	0.005	ANZG (2018)		
		MB01R^	TBD	Site-specific 95th percentile		
		MB07	2.2	Site-specific 95th percentile		
		MB09	5.7	Site-specific 95th percentile		
		MB10	1.2	Site-specific 95th percentile		
		MB12	8.4	Site-specific 95th percentile		
Strontium	mg/L	MB12R^	TBD*	Site-specific 95th percentile		
		MB14	TBD*	Site-specific 95th percentile		
		MB15	TBD*	Site-specific 95th percentile		
		MB16	TBD*	Site-specific 95th percentile		
		MB17	TBD*	Site-specific 95th percentile		
		MB18	TBD*	Site-specific 95th percentile		
		MB01R^	0.0005*	ANZG 2018		
		MB07	0.003	Site-specific 95th percentile		
		MB09	0.005	Site-specific 95th percentile		
		MB10	0.0005*	ANZG 2018		
		MB12	0.0005*	ANZG 2018		
Uranium	mg/L	MB12R^	0.0005*	ANZG 2018		
		MB14	0.0005*	ANZG 2018		
		MB15	0.0005*	ANZG 2018		
		MB16	0.0005*	ANZG 2018		
		MB17	0.0005*	ANZG 2018		
		MB18	0.0005*	ANZG 2018		
TRH (C6-C10)	μg/L	All bores	<20	LOR		
TRH (C10-40)	μg/L	All bores	<50	LOR		
Major Ions						
Major ions (mg/L) (calcium, chloride, potassium, magnesium, sodium, bicarbonate, carbonate)	mg/L	All bores	For interpretation purposes only			
Hardness	mg/L	All bores	For interp	pretation purposes only		

Notes:

All metals and metalloids must be measured as 'dissolved' (from analysis of a field filtered sample) and total (unfiltered). Limits are based on 'dissolved' measurements.

^{*} Site-specific limits to be provided in accordance with condition PRCP8.

[^] indicates replacement bores to be installed to replace dry bores and bores that require relocation due to mining activities.

EPP WQO: Groundwater quality parameters derived from EPP (water) policy 2009 Isaac River Sub-basin Environmental Values and Water Quality Objectives Basin No. 130 (part), including all waters of the Isaac River Sub-basin (including Connors River), Zone 34-deep (80th percentile).

Definitions:

Appropriately qualified person (AQP) means a person who has professional qualifications, training, skills or experience relevant to the nominated subject matter and can give authoritative assessment, advice and analysis on performance relating to the subject matter using the relevant protocols, standards, methods or literature.

END OF PRCP SCHEDULE

^{*} Requires additional investigated to ensure it is indicative of background conditions.